

Wednesday, September 30, 2020

NOTICE: Public attendance at public meetings is restricted due to COVID-19 concerns. To access and participate in meetings remotely, please call 641-939-8108 for meeting information.

- 1. 9:00 A.M. Call To Order Courthouse Large Conference Room
- 2. Pledge Of Allegiance
- 3. Approval Of Agenda
- 4. Approval Of Claims For Payment

Documents:

VENDOR PUBLICATION REPORT.PDF

5. Utility Permits & Secondary Roads Department

Documents:

UTILITY PERMIT APPLICATION UT-20-032.PDF UTILITY PERMIT APPLICATION UT-20-033.PDF

6. Application For Use Of Courthouse Grounds

Documents:

APPLICATION FOR USE OF COURTHOUSE GROUNDS.PDF

7. Annual Urban Renewal Report, Fiscal Year 2019-2020

Documents:

ANNUAL URBAN RENEWAL REPORT, FY 2019-2020.PDF

- 8. Authorize Auditor To Enter Into Agreement For Receipt Of Grant
- 9. Tax Abatement Request For Mobile Home

Documents:

TAX ABATEMENT REQUEST.PDF

- 10. Motion On Zoom "Chat" Features
- 11. Change Of Status Sheriff's Office

Documents:

CHANGE OF STATUS - SHERIFFS OFFICE.PDF

- 12. Emergency Management Update
- 13. Public Comments
- 14. Other Business
- 15. Adjournment/Recess
- 16. 9:30 A.M. Drainage VIEW REGULAR DRAINAGE MEETING AGENDA Courthouse Large Conference Room
- 17. 1:00 P.M. IGHCP Work Session, Re: Avesis Renewal Courthouse Large Conference Room

Ha

Payment Date Range: 09/30/2020 - 09/30/2020

Vendor Name	Vendor Number	Total Paymonts
Alliant Energy	4253V	Total Payments 152.61
Angela De La Riva	100411	137.25
Campbell Supply Co	620V	552.11
Carson Welding & Concrete Prod	2620V	190.00
Casey's General Store	100007	56.60
Casey's General Store	62974V	40.00
CenturyLink	4569V	329.23
City of New Providence	515V	28.43
Concrete Inc	3067V	3,559.50
Connie J Mesch	1020E	50.00
Contech Engineered Solutions	2398V	11,385.44
ElectionSource	2425V	1,660.50
Fareway Stores	717V	184.56
Faris Custom, LLC	100682	3,555.00
GATR Truck Center	100679	212,937.06
Gehrke Quarries, Inc.	145V	3,192.08
Grass Masters Lawn & Landscaping Service	100587	4,130.00
Greg Smith Equipment Sales	100683	5,645.00
Holiday Inn Des Moines Airport	4412V	1,098.72
IP Pathways	2217V	9.54
Jody L Mesch	58E	40.00
Knight Sanitation	993V	425.00
Lawson Products Inc	5826V	1,746.85
Linda Coffman	100676	500.00
Mail Services LLC	63827V	534.11
Marla Kay Williams	2268V	410.20
Martin Marietta Aggregate	4141V	8,914.84
Mary Maakestad	100675	500.00
McKesson Medical Surgical	2735V	429.16
Meagan Pass	100681	236.25
Midland Power Cooperative	2478V	2,016.14
Murphy Tractor & Equipment	2286V	547.34
NAPA Auto Parts	617V	16.99
Polk County Treasurer	62794V	184.77
Quality Automotive Inc	61237V	208.30
Quality Carpet Cleaning	62306V	839.30
Reliable1	1102V	2,441.33
Ross Excavating & Drainage	2495V	8,005.00
Stetson Building Products, LLC.	100649	5,018.88
Steven G Recker	219E	5.00
Storey Kenworthy	61798V	90.03
Summit Food Service LLC	2332V	4,562.25
Terry's Cemetery Restoration & Repair	100582	2,025.00
U.S. Cellular	62000V	688.03
Verizon Connect Nwf, Inc	100620	18.19
Verizon Wireless	63648V	1,714.46
VISA	150V	2,514.85
Vogel Traffic Services	63740V	54,531.07
Walmart Community	62446V	313.12
Wesley Wiese	522E	40.00
Wilson Restaurant Supply Inc	63439V	289.82
Windstream	84V	1,122.16
	Grand Total: 349,822.07	



HARDIN COUNTY UTILITY PERMIT APPLICATION

Permit No:	U	- 6	20-	03;	2
	ndergro erial	und			

Permanent Installation

This is a Utility Permit Application for telecommunications, electric, gas, water and sewer utilities. The applicant agrees to comply with the following permit requirements. Compliance shall be determined by the sole discretion of the County Engineer as deemed necessary to promote public health, safety, and general welfare. These requirements shall apply unless waived in writing by the County Engineer prior to installation.

APPLICANT NAME: IOWA POWER AND LIGHT		
STREET ADDRESS: 410 LAWLER AVE		
CITY: IOWA FALLS	STATE: <u>IA</u> ZIP: <u>50126</u>	
PHONE: 641-648-7601 FAX:	CONTACT PERSON: CHAD RALSTON	
	ROUND MISSLE RD AT 29493 215TH INSTALL DUCT ACROSS	RD

1. LOCATION PLAN

An applicant shall file a completed location plan as an attachment to this Utility Permit Application. The location plan shall set forth the location of the proposed line on the secondary road system and include a description of the proposed installation.

2. WRITTEN NOTICE

At least five (5) working days prior to the proposed installation, an applicant shall file with the County Engineer a written notice stating the time, date, location, and nature of the proposed installation.

3. INSPECTION

The County Engineer may provide a full-time inspector during the installation of all lines to ensure compliance with this Utility Permit. The inspector shall have the right, during reasonable hours and after showing proper identification, to enter any installation site in the discharge of the inspector's official duties, and to make any inspection or test that is reasonably necessary to protect the public health, safety, and welfare.

4 INSPECTION FEES

The applicant shall pay actual costs directly attributable to the installation inspection conducted by the County Engineer. Within thirty (30) days after completion of the installation, the County Engineer shall submit a statement for inspection services rendered. The applicant agrees to reimburse the county within thirty (30) days of billing.

5. REQUIREMENTS

The installation inspector shall assure that the following requirements have been met:

- A. Construction signing shall comply with the Manual on Uniform Traffic Control Devices
 B. Depth (Add additional depth if ditch has silted to the thickness of the deposited silt.) The minimum depth
- of cover shall be as follows: 48"

60"

Telecom	municatio	ons :	36"	E	Electi	ric	
Gas			48"	\	Nate	r	
Sewer			60"				
			-				

- C. Minimum roadway overhead clearance for utility lines shall be 20 feet.
 D. The applicant shall use reference markers in the right-of-way (ROW) boundary to locate line and changes in alignment as required by the County Engineer. A permanent warning tape shall be placed one (1) foot above all underground utility lines.
- All tile line locations shall be marked with references located in the ROW line.
- No underground utility lines shall cross over a crossroad drainage structure without approval from the F. County Engineer
- G. Residents along the utility route shall have uninterrupted access to the public roads. An all weather
- Access shall be maintained for residents adjacent to the project.
 After construction, granular surfacing shall be added to the road by the applicant to restore the road to its original condition. After surfacing has been applied, the road surface shall be reviewed by the County Engineer once the road has been saturated, to determine if additional surfacing on the roadway by the applicant is necessary.
- All damaged areas within the ROW shall be repaired and restored to at least their former condition by the 1. applicant or the cost of any repair work caused to be performed by the county will be assessed against the applicant.
- Areas disturbed during construction which present an erosion problem shall be solved by the applicant in J. a manner approved by the County Engineer. All trenches, excavations, and utilities that are knifed shall be properly tamped.
- Κ.
- All utilities shall be located between the bottom of the backslope and the bottom of the foreslope, unless otherwise approved in writing by the County Engineer prior to installation.
- Road crossing shall be bored. The depth below the road surface shall match the minimum depth of cover М. for the respective utility.

6. NON-CONFORMING WORK The County Engineer may halt the installation at any time if the applicant's work does not meet the requirements set forth in this Utility Permit Application.

7. COUNTY INFRACTION

separate offense. 8. HOLD HARMLESS

\$1,000,000.

9. PERMIT REQUIRED

10. RELOCATION

DATE: 9/28/20

SIGNATURE: Matthew O. Deam

Violation of this permit is a county infraction under Iowa Code Section 331.307, punishable by a civil penalty of \$100 for each violation. Each day that a violation occurs or is permitted to exist by the applicant constitutes a

The utility company shall save this county harmless of any damages resulting from the applicant's operations. A copy of a certificate of insurance naming this county as an additional insured for the permit work shall be filed in the County Engineer's Office prior to installation. The minimum limits of liability under the insurance policy shall be

No applicant shall install any lines unless such applicant has obtained a Utility Permit from the County Engineer and has agreed in writing that said installation will comply with all ordinances and requirements of the county for such work. Applicants agree to hold the county free from liability for all damage to applicant's property which occurs proximately as a result of the applicant's failure to comply with said ordinances or requirements.

The applicant shall, at any time subsequent to installation of utility lines, at the applicant's own expense, relocate or remove such lines as may become necessary to conform to new grades, alignment or widening of ROW

COMPANY: INTERSTATE POWER AND LIGHT

POAD SUPFACE INSTALLATION LINE Ŧ

January 2012

4

BORED INSTALLATION DETAIL

RECOMMENDED FOR APPROVAL:

resulting from maintenance or construction operations for highway improvements.

COUNTY ENGINEER

APPROVAL:

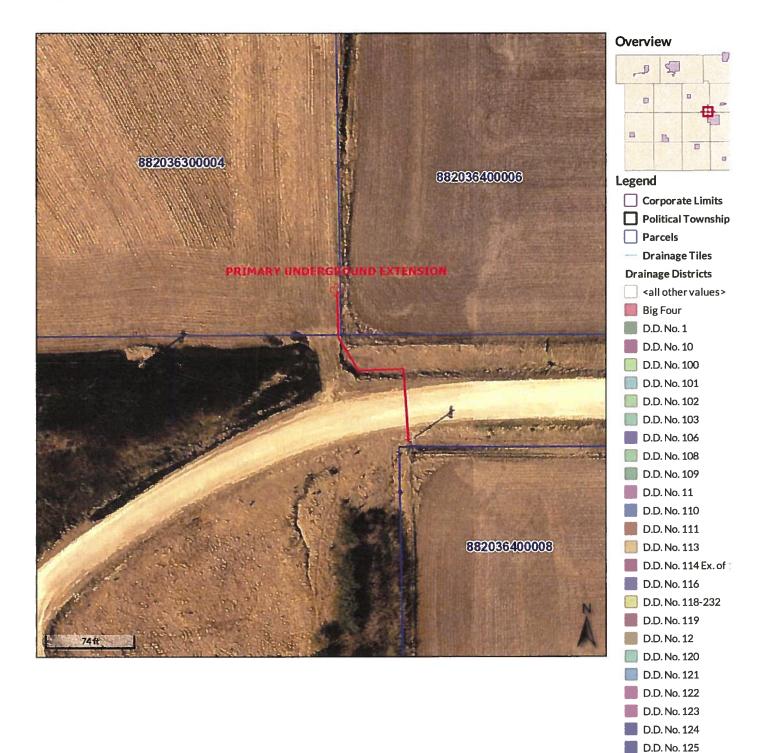
DATE:

DATE:

CHAIRMAN, BOARD OF SUPERVISORS

NON-BORED INSTALLATION DETAIL


Beacon[™] Hardin County, IA



D.D. No. 127
D.D. No. 128
D.D. No. 129
D.D. No. 13
D.D. No. 130
D.D. No. 130 EXT 1
D.D. No. 131







Disclaimer: The maps included in this website do not represent a survey and are compiled from official records, including plats, surveys, recorded deeds, and contracts, and only contain information required for government purposes. No warranties, expressed or implied, are provided for the data herein, its use or its interpretation. Hardin County assumes no responsibility for use or interpretation of the data. Any person that relies on any information obtained from this site does so at his or her own risk. All critical information should be independently verified.

Drainage District Disclaimer: This drainage district information is compiled from official records and available information. The level of information varies for each district. No liability is assumed for the accuracy of the data delineated herein, either express or implied by Hardin County or its employees. This data only contains information required for county purposes. See additional documents and maps for more detailed information. Please contact Hardin County at <u>drainage@hardincountyia.gov</u> or 641-939-8111 for additional information.

Date created: 9/28/2020 Last Data Uploaded: 9/25/2020 11:44:59 PM





. The applicant

HARDIN COUNTY UTILITY PERMIT APPLICATION

⊠ Underground ☐ Aerial	Permanent Installation Temporary Installation
	elecommunications, electric, gas, water and sewer utilities rmit requirements. Compliance shall be determined by the

sole discretion of the County Engineer as deemed necessary to promote public health, safety, and general welfare. These requirements shall apply unless waived in writing by the County Engineer prior to installation.

APPLICANT NAME:	IOWA POWER AND LIGHT				
STREET ADDRESS:	410 LAWLER AVE				
CITY: IOWA FALLS		STATE:	ΙΑ	ZIP:	50126
PHONE: 641-648-760	1 FAX:	co	NTACT PERSON:	CHAD F	ALSTON
	NSTALL PRIMARY UNDERGROUNI	D MISSLE	RD AT 286174 O AVE		L DUCT ACROSS RD

1. LOCATION PLAN

Permit No: U.T-20-033

An applicant shall file a completed location plan as an attachment to this Utility Permit Application. The location plan shall set forth the location of the proposed line on the secondary road system and include a description of the proposed installation.

2. WRITTEN NOTICE

At least five (5) working days prior to the proposed installation, an applicant shall file with the County Engineer a written notice stating the time, date, location, and nature of the proposed installation.

3. INSPECTION

The County Engineer may provide a full-time inspector during the installation of all lines to ensure compliance with this Utility Permit. The inspector shall have the right, during reasonable hours and after showing proper identification, to enter any installation site in the discharge of the inspector's official duties, and to make any inspection or test that is reasonably necessary to protect the public health, safety, and welfare.

4. INSPECTION FEES

The applicant shall pay actual costs directly attributable to the installation inspection conducted by the County Engineer. Within thirty (30) days after completion of the installation, the County Engineer shall submit a statement for inspection services rendered. The applicant agrees to reimburse the county within thirty (30) days of billing.

5. REQUIREMENTS

The installation inspector shall assure that the following requirements have been met:

- Construction signing shall comply with the Manual on Uniform Traffic Control Devices B. Depth – (Add additional depth if ditch has silted to the thickness of the deposited silt.) The minimum depth of cover shall be as follows:
 - Telec

Telecommunications 36"	Electric48"
Gas48"	Water60"
Sewer60"	

- C. Minimum roadway overhead clearance for utility lines shall be 20 feet.
 D. The applicant shall use reference markers in the right-of-way (ROW) boundary to locate line and changes in alignment as required by the County Engineer. A permanent warning tape shall be placed one (1) foot D above all underground utility lines.
- All tile line locations shall be marked with references located in the ROW line. E.
- No underground utility lines shall cross over a crossroad drainage structure without approval from the E. County Engineer.
- G. Residents along the utility route shall have uninterrupted access to the public roads. An all weather access shall be maintained for residents adjacent to the project. H. After construction, granular surfacing shall be added to the road by the applicant to restore the road to its
- original condition. After surfacing has been applied, the road surface shall be reviewed by the County Engineer once the road has been saturated, to determine if additional surfacing on the roadway by the applicant is necessary.
- All damaged areas within the ROW shall be repaired and restored to at least their former condition by the \mathbf{I}_{2} applicant or the cost of any repair work caused to be performed by the county will be assessed against the applicant.
- Areas disturbed during construction which present an erosion problem shall be solved by the applicant in J. a manner approved by the County Engineer.
- All trenches, excavations, and utilities that are knifed shall be properly tamped. All utilities shall be located between the bottom of the backslope and the bottom of the foreslope, unless L. otherwise approved in writing by the County Engineer prior to installation.
- M. Road crossing shall be bored. The depth below the road surface shall match the minimum depth of cover for the respective utility.

January 2012

6. NON-CONFORMING WORK

SIGNATURE: Matthew O. Deam

RECOMMENDED FOR APPROVAL:

The County Engineer may halt the installation at any time if the applicant's work does not meet the requirements set forth in this Utility Permit Application.

7. COUNTY INFRACTION Violation of this permit is a county infraction under Iowa Code Section 331.307, punishable by a civil penalty of \$100 for each violation. Each day that a violation occurs or is permitted to exist by the applicant constitutes a

separate offense. 8. HOLD HARMLESS

\$1,000,000.

10. RELOCATION

DATE: 9/28/20

DATE:

APPROVAL: DATE: ___

The utility company shall save this county harmless of any damages resulting from the applicant's operations. A copy of a certificate of insurance naming this county as an additional insured for the permit work shall be filed in the County Engineer's Office prior to installation. The minimum limits of liability under the insurance policy shall be

9. PERMIT REQUIRED No applicant shall install any lines unless such applicant has obtained a Utility Permit from the County Engineer

and has agreed in writing that said installation will comply with all ordinances and requirements of the county for such work. Applicants agree to hold the county free from liability for all damage to applicant's property which occurs proximately as a result of the applicant's failure to comply with said ordinances or requirements.

The applicant shall, at any time subsequent to installation of utility lines, at the applicant's own expense, relocate or remove such lines as may become necessary to conform to new grades, alignment or widening of ROW

COMPANY: INTERSTATE POWER AND LIGHT

COUNTY ENGINEER

NON-BORED INSTALLATION DETAIL

4

CHAIRMAN, BOARD OF SUPERVISORS


resulting from maintenance or construction operations for highway improvements.

T 40-


BORED INSTALLATION DETAIL

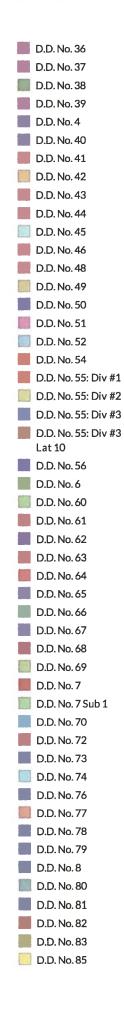
January 2012

Beacon[™] Hardin County, IA



D.D. No. 13 D.D. No. 130 D.D. No. 130 EXT 1







Disclaimer: The maps included in this website do not represent a survey and are compiled from official records, including plats, surveys, recorded deeds, and contracts, and only contain information required for government purposes. No warranties, expressed or implied, are provided for the data herein, its use or its interpretation. Hardin County assumes no responsibility for use or interpretation of the data. Any person that relies on any information obtained from this site does so at his or her own risk. All critical information should be independently verified.

Drainage District Disclaimer: This drainage district information is compiled from official records and available information. The level of information varies for each district. No liability is assumed for the accuracy of the data delineated herein, either express or implied by Hardin County or its employees. This data only contains information required for county purposes. See additional documents and maps for more detailed information. Please contact Hardin County at <u>drainage@hardincountyia.gov</u> or 641-939-8111 for additional information.

Date created: 9/28/2020 Last Data Uploaded: 9/25/2020 11:44:59 PM



or to Angela Silvey at <u>asilvey@hardincount</u>	102	FILED
Date(s) of use: October 5-23	(Subject to change)	
Time of use (start and end times):		SEP 2 9 2020
Group requesting use: CUDIO IN		
Name of person responsible:	anuneman	HARDIN COUNTY AUD
Address:		
Telephone #:		
E-mail address: Name of event: Domestic Violen		
Type of event:		
	1.1001 10.00	- Loss at loss of
Specific areas of Courthouse grounds you r		of anit rout
Is the event open to the general public?		•
Number of participants expected:		e e e e e e e e e e e e e e e e e e e
What equipment will be used on the Court		
dometic volence	······	
When will equipment be set up?		
If held outside, will food be served for a fee	e? 🗌 Yes 🗌 No	
If yes, has the appropriate Health Departm	ent permit been obtained? 🛛 Y	es 🗌 No
Has this group used Courthouse grounds for	or other events? 🗌 Yes 🗌 No	
If yes, please list functions and dates:		
A liability insurance policy naming the Cou at the time of the event. Does this group ha		
have read the <i>Policy for Use of Courthouse</i> and neat condition after use. I am liable for participates in this scheduled event. By sig egarding any damage which may occur as	r all damages, expenses, and loss c ming this application, I agree to de	aused by any person who attends c fend and hold harmless the County
milikhunemen	Jept.	29,2020
inature of Re sponsible Person	Date	
	FOR COUNTY USE ONLY	
e Received:9/29/2020		
Certificate of Insurance Received:	1. <u>1.</u> 	

Levy Authority Summary Local Government Name: Local Government Number:	HARDIN COUNTY 42			
Active Urban Renewal Areas			U.R. #	# of Tif Taxing Districts
HARDIN COUNTY JENNINGS PARE	K URBAN RENEWAL		42011	1
HARDIN COUNTY PINE LAKE COF	N PROCESSORS URBAN RE	NEWAL	42012	2
GARDEN WIND FARM URBAN REI	NEWAL		42014	4
TIF Debt Outstanding:		860,199		
TIF Sp. Rev. Fund Cash Balance as of 07-01-2019:	320,022	0	Amount of 07-01-2019 Ca Restricted for LMI	ish Balance
TIF Revenue:	288,691			
TIF Sp. Revenue Fund Interest:	0		×	
Property Tax Replacement Claims	0			
Asset Sales & Loan Repayments:	0			
Total Revenue:	288,691			
Rebate Expenditures:	17,692			
Non-Rebate Expenditures:	263,928			
Returned to County Treasurer:	0			
Total Expenditures:	281,620			
TIF Sp. Rev. Fund Cash Balance			Amount of 06-30-2020 Ca	sh Balance
as of 06-30-2020:	327,093	0	Restricted for LMI	
Year-End Outstanding TIF Obligations, Net of TIF Special Revenue Fund Balance:		251,486		T.

APPROVED BY HARDIN COUNTY **BOARD OF SUPERVISORS**

Chairman

Date

 \mathcal{H}_{i}

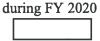
Urban Renewal Area Data C Local Government Name: Urban Renewal Area: UR Area Number:	ollection HARDIN CO HARDIN CO 42011	· · ·	INGS PAR	K URB	AN RENI	EWA	L			
UR Area Creation Date:	06/2002									
UR Area Purpose:	See attached	plan								
Tax Districts within this Urban Renewal AreaBaseIncrementIncrementNo.No.No.Used										
IOWA FALLS CITY/IOWA FALLS S	CH/CO UR1 CA	RBO TECH IN	CREMENT				420140	420141	0	
Urban Renewal Area Value	by Class - 1/1	l/2018 for F	Y 2020							
Agricultural	Residential	Commercial	Industrial	Other	Military	Total	Gas	/Electric Utili	ty To	tal
Assessed	0 0	0	0	0	0	()		0	0
Taxable	0 0	0	0	0	0	()		0	0
Homestead Credits										0
TIF Sp. Rev. Fund Cash Balance	:				Amou	nt of (07-01-	2019 Cash	Balanc	e
as of 07-01-2019:		0	0)	Restric	ted f	or LM	Ι		

TIF Revenue:	0		
TIF Sp. Revenue Fund Interest:	0		
Property Tax Replacement Claims	0		
Asset Sales & Loan Repayments:	0		
Total Revenue:	0		
· · · · · · · · · · · · · · · · · · ·			
Rebate Expenditures:	0		
Non-Rebate Expenditures:	0		
Returned to County Treasurer:	0		
Total Expenditures:	0		
TIF Sp. Rev. Fund Cash Balance			Amount of 06-30-2020 Cash Balance
as of 06-30-2020:	0	0	Restricted for LMI

The internal loans in 2011-2014 from the Gen.Fund were required to make the bond payments. TIF revenue wasn't enough to do so. The loans are repaid by TIF revenue which will be entirely recaptured between 2015 and 2018. They are included in TIF rev.

256 Characters Left

Sum of Private Investment Made Within This Urban Renewal Area



TIF Taxing District Data Collection

III Ianing District Data Ou	neenon							
Local Government Name:	HARDIN CO	DUNTY (42)						
Urban Renewal Area:	HARDIN CO	DUNTY JENN	INGS PAR	K URB	AN REN	EWAL	(42011)	
TIF Taxing District Name:	IOWA FALI	LS CITY/IOW	A FALLS S	SCH/CC	UR1 CA	RBO T	ECH INCREMEN	ſΤ
TIF Taxing District Inc. Number:	420141							
TIF Taxing District Base Year:	2001						ID Destau	
FY TIF Revenue First Received:	2004			Slum			UR Design No	Ation
Subject to a Statutory end date?	Yes			Blighted	đ		No	
Fiscal year this TIF Taxing District				-	nic Developr	nent	04/200	2
statutorily ends:	2023				-			
TIF Taxing District Value by Clas	s - 1/1/2018 fo	r FY 2020						
Agricultura	Residential	Commercial	Industrial	Other	Military	Total	Gas/Electric Utility	Total
Assessed	0 0	0	0	0	0	0		0 0
Taxable	0 0	0	0	0	0	0		0 0
Homestead Credits								0

	Frozen Base Value	Max Increment Value	Increment Used	Increment Not Used	Increment Revenue Not Used
Fiscal Year 2020	7,070	0	0	0	0

FY 2020 TIF Revenue Received: 0

Urban Renewal Ar Local Government Nar Urban Renewal Area: UR Area Number:		HARDIN	I COUNTY (I COUNTY I	· /	E COF	RN PROC	ESSORS U	TRBAN 1	RENEWA	L
UR Area Creation Dat	e:	08/2003								
UR Area Purpose:		see attacl	ned plan							
Tax Districts within	this Urba	ın Renewa	l Area					Base No.	Increment No.	Increment Value Used
CLAY TWP/AGWSR SC	H/PLCP TI	F INCREME	T					420146	420147	0
CLAY TWP NRP								420216		609,880
Urban Renewal Ar	ea Value	by Class	- 1/1/2018	for FY 20)20					
A	Agricultural		Commercial	Industrial	Other	Military	Total	Gas/Elec	tric Utility	Total
Assessed	0	0	0	1,418,830					0	, , ,
Taxable	0	0	0	1 ,276,9 47	0	0	1,276,947		0	1,276,947
Homestead Credits	ach Dalana						Amount of	C 07 01 4	1010 Cash	Delence
TIF Sp. Rev. Fund Case of 07-01-2019:	asii Dalano	e	5,807		0		Restricted			Dalalice
as 01 0/-01-2017.			3,007		U		Restricted	IOI LAN	1	
TIF Revenue:			13,141							
TIF Sp. Revenue Fund	Interest:		0							
Property Tax Replacen		S	0							
Asset Sales & Loan Re			0							
Total Revenue:			13,141							
Rebate Expenditures:			17,692							
Non-Rebate Expenditu	ires:		0							
Returned to County Tr			0							
Total Expenditures:			17,692							
TIF Sp. Rev. Fund C	ash Balanc	e				il and	Amount o	f 06-30-	2020 Cash	Balance
as of 06-30-2020:			1,256		0		Restricted			

Projects For HARDIN COUNTY PINE LAKE CORN PROCESSORS URBAN RENEWAL

NRP

Description: Classification: Physically Complete: Payments Complete: Expansion/cold storage Industrial/manufacturing property Yes No

Debts/Obligations For HARDIN COUNTY PINE LAKE CORN PROCESSORS URBAN RENEWAL

NRP rebate

Debt/Obligation Type:	Rebates
Principal:	282,307
Interest:	0
Total:	282,307
Annual Appropriation?:	No
Date Incurred:	12/22/2016
FY of Last Payment:	2029

Rebates For HARDIN COUNTY PINE LAKE CORN PROCESSORS URBAN RENEWAL

33460 170th St Steamboat Rock, IA

TIF Expenditure Amount:	12,284
Rebate Paid To:	NRP
Tied To Debt:	NRP rebate
Tied To Project:	NRP
Projected Final FY of Rebate:	2029

33460 170th St Steamboat Rock

TIF Expenditure Amount:	5,408
Rebate Paid To:	NRP (prior FY 2nd half payment)
Tied To Debt:	NRP rebate
Tied To Project:	NRP
Projected Final FY of Rebate:	2019

PLCP bonds are paid in full (FY19). The NRP rebate is up to 300,000 maximum over ten years.

256 Characters Left

Sum of Private Investment Made Within This Urban Renewal Area during FY 2020



~

TIF Taxing District Data Co	llection			
Local Government Name:	HARDIN COUNTY	(42)		
Urban Renewal Area:	HARDIN COUNTY	PINE LAKE C	ORN PROCESSOR	S URBAN RENEWAL (42012)
TIF Taxing District Name:	CLAY TWP/AGWS	R SCH/PLCP T	IF INCREMENT	
TIF Taxing District Inc. Number:	420147			
TIF Taxing District Base Year:	2002			UR Designation
FY TIF Revenue First Received:	2007		Slum	No
Subject to a Statutory end date?	Yes		Blighted	No
Fiscal year this TIF Taxing District			Economic Developm	ent 06/2003
statutorily ends:	2023		-	
TIF Taxing District Value by Class				
Agricultural				Total Gas/Electric Utility Total
Assessed	0 0	0	0 0 0	
Taxable Homestead Credits	0 0	0	0 0 0	0 0 0
Homestead Credits				U
Frozen Base Value	Max Increment Value	Increment Used	Increment Not Used	Increment Revenue Not Used
Fiscal Year 2020 166,385	0	0	0	0
	-	-	-	
FY 2020 TIF Revenue Received:	0			
	•			
TIF Taxing District Data Co	llection			
Local Government Name:	HARDIN COUNTY	(42)		
Urban Renewal Area:	HARDIN COUNTY	PINE LAKE C	ORN PROCESSOR	S URBAN RENEWAL (42012)
TIF Taxing District Name:	CLAY TWP NRP			
TIF Taxing District Inc. Number:	420217			
TIF Taxing District Base Year:	2016		Slum	UR Designation No
0			Slum	190

TIE Towing District Dags Voor	2016		OIL Designation
TIF Taxing District Base Year:	2010	Slum	No
FY TIF Revenue First Received:			
1.1 The Revenue Plist Received.		Blighted	No
Subject to a Statutory end date?	No	5	
Subject to a Statutory chu date:	140	Economic Development	No
		•	

TIF Taxing District Value by Class - 1/1/2018 for FY 2020

0	Agricultural		Commercial	Industrial	Other	Military	Total	Gas/Electric Utility	Total
Assessed	0	0	0	1,418,830	0	0	1,418,830	0	1,418,830
Taxable	0	0	0	1,276,947	0	0	1,276,947	0	1,276,947
Homestead Credits									0

	Frozen Base Value	Max Increment Value	Increment Used	Increment Not Used	Increment Revenue Not Used
Fiscal Year 2020	808,950	609,880	609,880	0	0

FY 2020 TIF Revenue Received: 13,141

Urban Renewal Area Data Collection

Local Government Name: Urban Renewal Area:	HARDIN COUNTY (42) GARDEN WIND FARM URBAN RENEWAL
UR Area Number:	42014
UR Area Creation Date:	06/2010

UR Area Purpose: See attached plan

Tax Districts within this Urban Renewal Area	Base No.	Increment No.	Increment Value Used
CONCORD TWP/HUB-RAD SCH/GARDEN WIND TIF INCREMENT	420180	420181	10,119,096
GRANT TWP/HUB-RAD SCH/GARDEN WIND TIF INCREMENT	420182	420183	421,617
GRANT TWP/NESCO SCH/GARDEN WIND TIF INCREMENT	420184	420185	1,054,071
CONCORD TWP/NESCO SCH/GARDEN WIND TIF INCREMENT	420186	420187	1,264,883

Urban Renewal Area Value by Class - 1/1/2018 for FY 2020

	Agricultural	Residential	Commercial	Industrial	Other	Military	Total	Gas/Electric Utility	Total
Assessed	0	0	0	43,551,040	0	0	43,551,040	0	43,551,040
Taxable	0	0	0	39,195,936	0	0	39,195,936	0	39,195,936
Homestead Credits									0
TIF Sp. Rev. Fund	Cash Balar	ice					Amount o	f 07-01-2019 Cash	Balance
as of 07-01-2019:			314,215		(D	Restricted	l for LMI	
			,						
TIF Revenue:			275,550						
TIF Sp. Revenue Fu	nd Interest:		0						
Property Tax Replac		ns	0						
Asset Sales & Loan			0						
Total Revenue:	nopuymona		275,550						
i otar iterenaet			210,000						
Rebate Expenditures	5'		0						
Non-Rebate Expend			263,928						
Returned to County			0						
Total Expenditures			263,928						
1 Jun Daponulture	<i>3</i> 8		203,720						
TIF Sp. Rev. Fund	Cash Balar	ICA					Amount o	f 06-30-2020 Cash	Ralance
as of 06-30-2020:	Cash Dalai		325,837			D	Restricted		Datalle
as 01 00-30-2020.			543,037			U I	restricted	TOT LAVIT	AND A REAL PROPERTY.

Projects For GARDEN WIND FARM URBAN RENEWAL

County Road D-65

Description: Classification: Physically Complete: Payments Complete: Hot Mix Asphalt Overlay work, 8.0 miles Roads, Bridges & Utilities Yes No

County Road D-65

Description: Classification: Physically Complete: Payments Complete: Hot Mix Asphalt Overlay work, 8.0 miles Roads, Bridges & Utilities Yes No

Debts/Obligations For GARDEN WIND FARM URBAN RENEWAL

GO Bond 2017 Refunding/refinance

Debt/Obligation Type:	TIF Revenue Bonds/Notes
Principal:	565,000
Interest:	12,892
Total:	577,892
Annual Appropriation?:	No
Date Incurred:	05/10/2017
FY of Last Payment:	2022

Non-Rebates For GARDEN WIND FARM URBAN RENEWAL

TIF Expenditure Amount: Tied To Debt:

Tied To Project:

263,928 GO Bond 2017 Refunding/refinance County Road D-65

GO Bonds were refinanced/refunded in 2017. Additional cash was paid towards principal from the TIF fund balance. This shaved five years off the payment schedule.

256 Characters Left

Sum of Private Investment Made Within This Urban Renewal Area



TIF Taxing District Data Collection

i

Local Government Name:	HARDIN COUNTY (42)				
Urban Renewal Area:	GARDEN WIND FARM URBAN RENEWAL (42014)				
TIF Taxing District Name:	CONCORD TWP/HUB-RAD SCH/GARDEN WIND TIF INCREMENT				
TIF Taxing District Inc. Number:	420181				
TIF Taxing District Base Year: FY TIF Revenue First Received: Subject to a Statutory end date?	2010 2013 No	Slum Blighted Economic Development	UR Designation No No 05/2010		

TIF Taxing District Value by Class - 1/1/2018 for FY 2020

C	Agricultural	Residential	Commercial	Industrial	Other	Military	Total	Gas/Electric Utility	Total
Assessed	0	0	0	34,269,660	0	0	34,269,660	0	34,269,660
Taxable	0	0	0	30,842,694	0	0	30,842,694	0	30,842,694
Homestead Credits									0
	Frozen Base Value	e Max Inc	crement Value	Increment	Used	Increme	nt Not Used	Increment Revenue	Not Used
Fiscal Year 2020	0	30	,842,694	10,119,0)96	20,7	23,598	451,563	

FY 2020 TIF Revenue Received: 216,803

TIF Taxing District Data Collection

Local Government Name:	HARDIN COUNTY	HARDIN COUNTY (42)					
Urban Renewal Area:	GARDEN WIND FA	GARDEN WIND FARM URBAN RENEWAL (42014)					
TIF Taxing District Name:		GRANT TWP/HUB-RAD SCH/GARDEN WIND TIF INCREMENT					
TIF Taxing District Inc. Number	r: 420183						
TIF Taxing District Base Year:	2010		S1	UR Designation			
FY TIF Revenue First Received:	2013		Slum Blighted	No No			
Subject to a Statutory end date?	No		Economic Development	28			
			*				
TIF Taxing District Value by Cl	ass - 1/1/2018 for FY 20	20					
Agricultural	Residential Commercial	Industrial Other	Military Total	Gas/Electric Utility Total			
Assessed) 0 () 1,427,900 (0 1,427,900	0 1,427,900			
Taxable) 0 () 1,285,110 (0 1,285,110	0 1,285,110			
Homestead Credits				0			
Frozen Base Valu		Increment Used	Increment Not Used	Increment Revenue Not Used			
Fiscal Year 2020 0	1,285,110	421,617	863,493	18,833			

FY 2020 TIF Revenue Received: 9,010

TIF Taxing District Data Collection

Local Government Name: Urban Renewal Area: TIF Taxing District Name: TIF Taxing District Inc. Number:	GARDE	N COUNTY (N WIND FA TWP/NESC	RM URBA			· /	MENT	
TIF Taxing District Base Year: FY TIF Revenue First Received: Subject to a Statutory end date?	2010 2013 No				Slum Blighted Economic	Development	ע ע	ignation Io Io 2010
TIF Taxing District Value by Class	s - 1/1/201	8 for FY 202	0					
Agricultural	Residential	Commercial	Industrial	Other	Military	Total	Gas/Electric Utility	Total
Assessed 0	0	0	3,569,760	0	0	3,569,760	0	3,569,760
Taxable 0	0	0	3,212,784	0	0	3,212,784	0	3,212,784
Homestead Credits								0

	Frozen Base Value	Max Increment Value	Increment Used	Increment Not Used	Increment Revenue Not Used
Fiscal Year 2020	0	3,212,784	1,054,071	2,158,713	42,720

FY 2020 TIF Revenue Received: 22,567

TIF Taxing District Data Collection

Local Government			HARDIN COUNTY (42)						
Urban Renewal A			GARDEN WIND FARM URBAN RENEWAL (42014)						
TIF Taxing Distric			CONCORD TWP/NESCO SCH/GARDEN WIND TIF INCREMENT						
TIF Taxing Distric	a me. number:	420187						ID D	*
TIF Taxing District	Base Year:	2010				Slum			ignation Io
FY TIF Revenue Fir	st Received:	2013				Blighted		_	lo lo
Subject to a Statutor	y end date?	No					Development		2010
							-		
TIF Taxing Distric	t Value by Clas	s - 1/1/201	8 for FY 202	0					
-	Agricultural	Residential	Commercial	Industrial	Other	Military	Total	Gas/Electric Utility	Total
Assessed	0	0	0	4,283,720	0	0	4,283,720	0	4,283,720
Taxable	0	0	0	3,855,348	0	0	3,855,348	0	3,855,348
Homestead Credits									0
	Frozen Base Value	Max Incr	ement Value	Increment	Used	Increment	Not Used	Increment Revenue l	Not Used
Fiscal Year 2020	0	3,85	55,348	1,264,88	3	2,590),465	51,212	

FY 2020 TIF Revenue Received: 27,170

9-29-20 Dear Sir I was wondering since our trailer was totally destroyed by fire . On August 12 2020 If there is anyway a nce I pard the taxes for last year. If the taxes could be taken off the the insurance claim did not pay them The traily was a 16780 Built in 1999 It was a Dutchman. According to the IA Code 445. 63. I had the trailer paid off. I was paying the mourance Bottly. I am enclosing the article front the paper Thank you Carof Revents

rns down at Iowa bile home park

BY MATTHEW REZAB east of Iowa Falls burned " Eisentrager said he bement evacuated the building damaged. The fire was rethe blaze as law enforce-Wednesday afternoon. mrezab@iafalls.com · Park just off of Highway Dis is a total loss. No one was injured in thally started on the front on the far south end handbile home, which is lomobile home located of Chase Mobile Home, cated on Lot 31 of the park, in lieves the fire was accidendeck. No other trailers were pefore anyone could be hurt. Jowa Falls Fire Chief Scott Eisentrager confirmed the tinguishing the fire.

emergency responders, per-Williams and Ackley fire sonnel from the Alden, the scene as of 2:45 and the fire had been extinguished. departments assisted in ex-EMS personnel were still at ported at about 12:25 p.m. Iowa Falls firefighters and In addition to Iowa Falls



by a fire on Wednesday. There were no injuries. A home in the Chase Mobile Home Park east of Iowa Falls was destroyed

\$194.00 \$97 Delinquent 0	mber 2020 7.00	Please return this STU Hardin County Treasur Machel Eichmeier P.O. Box 391 1215 Edgington Avenue Eldora, IA 50627-0391 (641) 939-8230 TAX D	er	March 2021 payment. Mobile Home Tax 2020/2021 Parcel#26122D Park: CHA Receipt# 000136 March 2021 \$97.00 Delinquent April 1, 2021
Rewerts, John Rewerts, Carol K 23102 Hwy D15 Trir 31 Iowa Falls, IA 50126-0000		Rewerts, John 23102 Hwy D1 Iowa Falls, IA 5	5 Trlr 31	ol K
This is your Hardin County Mobile Hom If your taxes are paid by escrow, this stat making payments by person or mail.			-	o <i>in a safe place.</i> clude the stubs when
Receipt# 000136 1st Half Tax District: 050	00 2nd Half Tax Dist	rict: 05000		
Deedholder: Rewerts, John Rewerts, Carol K 23102 Hwy D15 Trlr 31 Iowa Falls, IA 50126-0000		NO	DTICE(S) TC	OWNER(S):
Mail To: Rewerts, John Rewerts, Carol K 23102 Hwy D15 Trlr 31 Iowa Falls, IA 50126-0000				
Park: CHA Lot: LOT 31 Parcel: 26122D		0\	WNERS:	
Mobile Home Tax Statement: Vin Number:	26122D	Re	werts, John	Rewerts, Carol K
Title Number: 42-W108822 Year/Make: 2000 DUTS Model: Square Foot: 1216 Rate: 0.16	Tax: DSC Credit Payments: Total:	\$194.00 \$0.00 \$0.00 \$194.00		
Payable Semiannually, In September 2020 and i Taxation period covered is from July 1, 2020 th Receipt# 000136			TUS:	
Mobile Home Tax:	Due in Sept. 2020:	\$97.00 Your Tax Receipt	Due in Ma Number is:	
Online Payment A	vailable a	at: www.io	watrea	asurers.org

Hardin County Treasurer	Sept 2020	\$97.00
Machel Eichmeier P.O. Box 391	Date Paid:	
1215 Edgington Avenue Eldora, 1A 50627-0391 (641) 939-8230	Check #	

Retain this lower portion for your records. Enter the date paid and your check number.

March 2021

Date Paid: ____

Check #

\$97,00

445.62 Abatement or refund in case of loss.

The board of supervisors has the authority to abate or refund in whole or in part the taxes of any person whose buildings, crops, stock, or other property has been destroyed by fire, tornado, or other unavoidable casualty, if that property has not been sold for taxes, or if the taxes have not been delinquent for thirty days at the time of the destruction. The loss for which abatement or refund is allowed shall be only that amount which is not covered by insurance. The loss of capital stock in a bank operated within the state and the making and paying of a stock assessment for the year that stock was assessed for taxation is a destruction within the meaning of this section.

[R60, §818; C73, §800; C97, §1307; C24, 27, 31, 35, 39, §**7237;** C46, 50, 54, 58, 62, 66, 71, 73, 75, 77, 79, 81, §445.62]

91 Acts, ch 191, §56 . Referred to in §331.401



HARDIN COUNTY Employee Change of Status Report

Please enter the following	g change(s) as of	09/15/2020					
		Date	_				
Name: Caden Hobson	n		_ Department:	Sheriff			
Address: 803 Butler S	t. Apt H3		Position: Dispatcher				
Ackley	la	50601	Salary/Hourly	y Rate: \$17.82			
City	State	Zip Code	_ ,				
Fund:			_				
Status: 🔀 Full-time	Permane	nt Part-time	Temporary/Seas	onal Part-time			
Reason of Change:							
Hired	Resignation						
Promotion	Retirement						
Demotion	🗌 Layoff						
Pay Increase	Discharge						
Leave of Absence			<u> </u>				
	Dates						
Other:							
(<u> </u>				-16			
Dates of Employment: _	07/19/2019 to _	09/15/2020 To	Last Day of (if applicab	Work9/15/2020			
Beyond the last day of w	ork, the following	vacation time v	vas (or will be paid): _	to			
Authorized by:	Jull 3	Dann Department Head	\mathcal{D}	From To <u> 22.SEP2020</u> Date			
Authorized by:	Board of S	Supervisors		Date			